

# Journal of Advanced Research Design



Journal homepage: https://akademiabaru.com/submit/index.php/ard ISSN: 2289-7984

# A Pothole Boundary Detection Algorithm using Image Segmentation Technique in Urban Road

Abdallah M. M. Alshami<sup>1</sup>, Hairol Nizam Mohd Shah<sup>1,\*</sup>, Mohd Fairus Abdollah<sup>1</sup>, Mohd Zamzuri Ab Rashid<sup>1</sup>, Mohd Ali Arshad<sup>2</sup>

<sup>1</sup> Department of Mechatronic Engineering, Faculty of Electrical Technology and Engineering, Universiti Teknikal Malaysia Melaka (UTeM), Hang Tuah Jaya, 76100 Durian Tunggal, Melaka, Malaysia

<sup>2</sup> Neuro Dynamics Enterprise, Kompleks Niaga Melaka Perdana, 75450 Ayer Keroh, Melaka, Malaysia

ARTICLE INFO	ABSTRACT
Article history: Received 27 January 2025 Received in revised form 21 February 2025 Accepted 2 May 2025 Available online 23 May 2025 <i>Keywords:</i> Pothole detection; image segmentation; road safety technology; edge detection	Urban road safety is critically undermined by the presence of potholes, which necessitate accurate detection and assessment for effective maintenance. This study introduces a specialized algorithm designed to precisely detect and delineate the boundaries of potholes using advanced image segmentation techniques. Employing Otsu's method and Canny edge detection, the algorithm seeks to accurately identify and contour the edges of potholes in urban road imagery. The research extends beyond mere detection, focusing on the accurate characterization of potholes, determining their parameters and defining their regions. Implemented in Python and utilizing libraries such as OpenCV, NumPy and Matplotlib, the algorithm is developed to be modular, thoroughly documented and performance optimized. Real-world testing is a cornerstone of this project, with field tests conducted to ensure the algorithm's effectiveness across various road conditions. Additionally, the algorithm's performance is meticulously evaluated against a diverse set of image datasets sourced from the internet, aiming to validate its robustness and reliability. The study's outcomes demonstrate the algorithm's potential to significantly contribute to road safety and infrastructure maintenance, offering a promising tool for urban road
algorithms	management authorities.

#### 1. Introduction

#### 1.1 Research Background

Urban road networks are vital arteries of cities, yet their integrity is frequently compromised by potholes, leading to significant safety hazards and economic losses [1]. Traditional methods for pothole detection and assessment often involve manual surveys and visual inspections, processes that are not only time-consuming but also prone to human error [2]. In recent years, the application of image processing techniques for automated pothole detection has emerged as a promising solution, offering the potential for greater accuracy and efficiency [3]. Despite advancements, the

\* Corresponding author

https://doi.org/10.37934/ard.132.1.6677

E-mail address: hnizam@utem.edu.my



challenge of accurately identifying and characterizing potholes in diverse urban environments persists, largely due to the limitations of current algorithms in distinguishing potholes from other road anomalies under varying conditions [4]. The development of sophisticated algorithms that can precisely detect, outline and measure the dimensions of potholes is crucial for timely and effective road maintenance. This research introduces an innovative algorithm that leverages state-of-the-art image segmentation techniques, including Otsu's method and Canny edge detection, to address these challenges. By employing Python and the OpenCV library, the algorithm not only aims to improve the accuracy of pothole detection but also facilitates the detailed analysis of their characteristics, thereby enhancing urban road safety and maintenance strategies [5]. The adoption of such advanced technologies underscores the shift towards more intelligent and automated systems for urban infrastructure management, marking a significant step forward in the quest to mitigate the adverse impacts of potholes on road safety and quality [6].

## 1.2 Literature Review

Pothole detection and the utilization of image processing techniques have garnered substantial attention in recent years [7]. This section conducts an exhaustive exploration of the existing literature, shedding light on the diverse facets of pothole detection and its integration with image processing technologies.

## 1.2.1 Image segmentation

Image segmentation techniques partition an image into meaningful segments [8]. The image segmentation uses different techniques for separating pothole area and non-pothole road area from the original pothole image [9]. These approaches help isolate pothole regions from the background, enabling more accurate analysis and detection [10]. The results of the segmentation method proposed by Li et al., [11] demonstrate an enhancement in the efficiency of subsequent pothole shape extraction. The primary improvement involves acquiring an initial search region. In this context, the segmentation method cantered around a geometric active contour outperforms the threshold-based segmentation methods. In recent study by Kim et al., [12] provide unsupervised vision-oriented technique that circumvents the need for costly machinery, extra filtering and a dedicated training stage. Lokeshwor et al., [13] proposed an automated method for detecting and assessing potholes, cracks and patches in video clips of Indian highways. Their approach involved segmentation, critical distress detection and classification and analysis of distinctive visual properties. The method achieved high accuracy for potholes and cracks, but lower accuracy for patches and struggled with distinguishing similar-looking objects. Christian Koch has introduced an innovative technique for automated pothole detection that relies on images of asphalt pavement surfaces. These images can be taken from existing survey videos or, in the future, obtained from road videos captured by everyday vehicles equipped with high-speed cameras [14]. The approach begins with dividing the pavement image into sections with defects and those without defects through a process called image segmentation [15].

## 1.2.2 Edge detection

Edge Detection involves identifying points in an image were brightness changes sharply and discontinuously [16]. These points are grouped into lines referred to as edges. Precise pothole localization heavily relies on effective edge detection [17] as it plays a crucial role in establishing



pothole shapes, thereby facilitating accurate analysis and classification [18]. Edge detection algorithms identify abrupt changes in pixel intensity [19], outlining potential pothole boundaries. Canny edge detection, Sobel operators and Robert's operators are among the widely used methods [20-22]. Ping *et al.*, [23] proposed a pothole classification model using edge detection in road image. In Wu *et al.*, [24] the method converts RGB (red, green and blue) image data, encompassing potholes and other objects, into greyscale to minimize computation. It employs an object detection algorithm to identify all objects except potholes. The identified object is eliminated, assigning a pixel value of 255 to treat it as a background. Moreover, to extract pothole characteristics, the contour of the pothole is derived via edge detection [25]. Krishnan *et al.*, [9] an overview of edge detection and other morphological operations was provided by applying them to certain images. However, this work faced challenges in verifying the accuracy of the methods employed [26].

## 1.2.3 Colour thresholding

Colour thresholding involves setting specific colour ranges to isolate features of interest, such as potholes, based on colour variations [27]. This technique is effective for differentiating between the road surface and potential pothole regions [28]. A model was proposed by Institute of Electrical and Electronics Engineers [29] trained on a dataset containing 568 pothole labels. The pothole detection algorithm employs colour-based checks to reduce false positives. Given the diverse shades of grey that potholes can exhibit, colour thresholding techniques have proven effective. The proposed thresholding method, as detailed in earlier work by Du *et al.*, [30], computes the absolute differences between pairs of colour channels (|R-G|, |R-B|, |G-B|). A threshold of 10 is employed here. Any computed value surpassing this threshold indicates a departure from the typical grey colour associated with potholes. This strategy effectively captures colour variations caused by potholes while minimizing false positives. Du *et al.*, [31] implemented a model for pothole and crack detection using predefined threshold values. The detection process involved various image processing techniques [32]. A significant challenge for the system lies in predetermined threshold values, as different potholes or cracks may require distinct values [33].

## 1.2.4 Morphological operations

Morphological operations refine the detected pothole boundaries by adjusting their shape, improving the quality of detection result [34]. The approach put forth by Wang *et al.*, [35] primarily encompasses two key aspects: pothole detection and pothole segmentation. Initially, the detection of potholes involves morphological processing of the wavelet energy field that has been constructed. And that shown using wavelet energy fields and morphological processing can accurately detect the pothole. Koch *et al.*, [36], successfully identified pothole issues by employing morphological thinning and elliptic regression techniques, achieving an accuracy rate of 86%. Pehere *et al.*, [37] employed a method that encompasses the collection of pavement images captured by an unmanned aerial vehicle [38]. This method distinguishes pavements with potholes from standard pavements by utilizing Morphological Operations on the acquired images. The success of this approach relies on the precise extraction of the Region of Interest [39]. Once the Region of Interest is accurately extracted, pothole detection is accomplished through the application of medium filters and the implementation of morphological operations for pixel filtering, all executed within the MATLAB framework [40].



## 1.2.5 Image enhancement

Image enhancement techniques improve image quality and visibility of specific features [41]. In pothole detection, they can highlight pothole details to distinguish them from the background [42]. And Image enhancement clarifies pothole-related features, aiding subsequent analysis steps and boosting the overall accuracy of pothole detection [43]. However, Image Enhancement is very essential and important technique used in image processing [3]. The role of image enhancement is to improve the content visibility of an image [44].

## 2. Methodology

#### 2.1 Introduction

The methodology for developing a Pothole Detection Algorithm tailored to urban road environments is unveiled. Integrating the robust capabilities of Python and the OpenCV library, the methodology unfolds across some strategic phases. The preliminary study initiates the exploration, delving into literature to glean insights into cutting-edge segmentation techniques. Following this, the data acquisition and pre-processing phase involve the collection of a diverse urban road image dataset and the application of resizing, greyscale conversion and noise reduction techniques The essence of the methodology is encapsulated in the third phase, where advanced segmentation techniques such as Otsu's Thresholding and Canny edge detection are executed using the OpenCV library. This lays the groundwork for the accurate identification of potential potholes. The subsequent phase delves into the intricacies of Connected Component Analysis and contour analysis, identifying individual potholes. Contour Analysis, Segmentation Masks.

## 2.2 Data Acquisition

As the initial step, gather road images with potholes in various conditions the images will be separated to apply and test the algorithm on the images. The Figure 1 shows some examples of road potholes that need to be detected by the proposed method to determine the region and identify the boundary and area for each.



Fig. 1. Different scenarios for pothole conditions



## 2.3 Apply Pre-Processing

The step after the data Acquisition is the pre-processing of the data and the purpose of preprocessing is to prepare the images for subsequent processing steps in addition to improving image quality, enhancing relevant features and reducing noise to make pothole region detection more accurate and robust.

#### 2.3.1 Greyscale conversion

The first step of pre-processing is greyscale conversion, the purpose of transforming colour images as illustrated in Figure 2 to greyscale to simplify processing and reduce computational cost, most pothole detection algorithms operate on greyscale images as shown in Figure 3.




Fig. 2. Pothole original image (RGB)



Fig. 3. Pothole greyscale

#### 2.3.2 Noise reduction

The second step of pre-processing is noise reduction and this proposed method and after the experiment, the outcome led to applying two noise reduction techniques using Gaussian blur as shown in Figure 4 and median filtering as shown in Figure 5 to suppress unwanted noise that can interfere with feature detection and segmentation, this will guarantee the efficiency of the proposed method whatever the characteristics of the image and the specific noise types because gaussian blur effective for reducing Gaussian noise (random variations in pixel intensities) and Preserves edges relatively well, essential for accurate pothole segmentation and median filtering Excels at removing salt-and-pepper noise (random black and white pixels) that made it better to preserve sharp edges. According to the pothole detection system dataset and types of image noises, after applying both techniques individually and in combination to evaluate their impact on noise reduction and edge preservation in specific images and to evaluate and refine the pre-processing pipeline to achieve the best possible results for the pothole detection system combining both techniques will be beneficial.



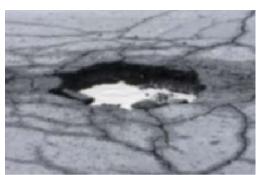


Fig. 4. Gaussian blur

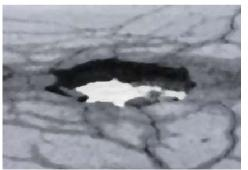


Fig. 5. Median filtering

## 2.4 Image Segmentation and Pothole Detection

The segmentation of an image involves the technique of partitioning it into multiple sets of pixels [45]. This pivotal process serves as the foundational step for tasks like image analysis, object representation, visualization and various applications in image processing across different fields [46]. The primary aim of image segmentation is to streamline and, if needed, modify the original image sample to make it more readily analysable [47]. Thresholding is a process for image segmentation that relies on the grey-level intensity value of pixels within an image [48].

## 2.4.1 Thresholding

There are three image thresholding techniques used to convert greyscale images into binary images (black and white) which are simple, adaptive and Otsu's thresholding techniques. Firstly, Otsu's thresholding method entails isolating objects by transforming the greyscale image, such as a pothole image, into a binary black-and-white representation. The process of image thresholding is a useful technique for dividing an image into distinct foreground and background components [48]. Secondly, simple thresholding sets a single threshold value for the entire image, which that easy to implement as pixels with intensity values above the threshold are set to white (foreground) and those below are set to black (background) but may does not work well for complex images with multiple intensity levels or uneven lighting. In addition, the Adaptive thresholding concept applies different threshold values to different local regions of the image. It can be implemented by considering the average or weighted average of pixel intensities in a neighbourhood around each pixel to determine the threshold for that specific pixel [49]. Finally, the focus of this project is on Otsu thresholding, which stands out as one of the most widely utilized thresholding algorithms due to its simplicity, robustness and adaptability [50]. In the project, Otsu's method will be used to determine an optimal threshold value that separates the pothole regions (darker areas) from the background. Otsu's method will be used to create a binary image where pixels above the threshold are set to white (potential potholes) and those below are set to black (background).

## 2.4.2 Edge detection

The Canny edge detection technique was employed for pothole edge identification and segmentation in prior works [51,52]. The application involves utilizing Canny edge detection on a binary image to precisely extract the edges of potential potholes [53]. In this project, Canny edge detection will be utilized to emphasize pothole edges post-segmentation. This is because the proposed method suggests that combining the Canny edge detection technique with a Gaussian filter leads to a more effectively segmented image.



## 2.5 Pothole Boundary Outlining

A contour is a continuous curve or boundary that represents the outline of an object or a region with the same intensity or colour in an image. In the proposed method contour analysis can be used to identify and analyse the boundaries of potential potholes after initial edge detection. By extracting relevant properties from the contours, such as the area or shape, one can distinguish potholes from other image features. Contours can be represented as a series of points or as a hierarchy, providing information about the relationships between different contours. Each point in the contour represents a coordinate on the boundary. Contour analysis is crucial for extracting meaningful information about objects within an image. There are two stages for contour analysis in the proposed methods Extract Contours as shown in Figure 6 and segmentation masks as shown in Figure 7. The Importance of extracting contours is to identify the actual potholes because sometimes shadows, cracks or debris are extracted by CCA as connected components. Once the true potholes are identified using contour analysis segmentation masks precisely separate the potholes from the background (pothole outlines) and this allows us to accurately identify the region of potholes.



Fig. 6. Extract contours



**Fig. 7.** Segmentation masks for pothole detection

#### 3. Results

This section elucidates the outcomes derived from the deployment of the Pothole Boundary Detection Algorithm, meticulously developed using Python and the OpenCV library. The algorithm's performance was evaluated across a diverse set of road images, capturing a wide range of pothole scenarios under varying environmental conditions. The primary objective was to assess the algorithm's proficiency in accurately identifying and outlining the boundaries of potholes, thereby addressing the research gap identified in the literature review.

#### 3.1 Algorithm Performance Overview

The algorithm was subjected to a comprehensive testing regimen, encompassing images with different levels of complexity, including variations in lighting, pothole sizes and road textures. The results demonstrated a high degree of accuracy in pothole detection, with the algorithm successfully identifying and delineating pothole boundaries across the majority of the test images.



## 3.2 Example Results

Several representative examples are provided to illustrate the algorithm's effectiveness as shown in Table 1.

#### Table 1

ImagesIllustrate the algorithm's effectivenessdescriptionClear DaylightThe algorithm effectively identified all visible potholes, accurately tracing their boundaries. The	Algorithm's effectiveness on pothole examples		
	ages I	Illustrate the algorithm's effectiveness	
Clear Daylight The algorithm effectively identified all visible potholes, accurately tracing their boundaries. The	scription		
	ear Daylight 7	The algorithm effectively identified all visible potholes, accurately tracing their boundaries. The	
Conditions precision in boundary detection facilitated a clear demarcation of the potholes from the	nditions p	precision in boundary detection facilitated a clear demarcation of the potholes from the	
(pothole 1) surrounding road surface	othole 1) s	surrounding road surface	
Wet Road Despite the reflective surface, the algorithm adeptly distinguished the potholes, showcasing its	et Road 🛛 🛛 🛛	Despite the reflective surface, the algorithm adeptly distinguished the potholes, showcasing its	
Surface robustness against variations in environmental conditions.	rface r	robustness against variations in environmental conditions.	
(pothole 2)	othole 2)		
Low-Light The algorithm maintained a commendable level of accuracy, identifying potholes with high	w-Light 1	The algorithm maintained a commendable level of accuracy, identifying potholes with high	
Conditions precision, underscoring the effectiveness of the pre-processing steps in enhancing image quality	nditions p	precision, underscoring the effectiveness of the pre-processing steps in enhancing image quality for	
(Pothole 3) reliable detection.	othole 3) r	reliable detection.	

## 3.2.1 Example pothole 1

The illustrated case in Figure 8 exemplifies the algorithm's proficiency in navigating through the complexities of image segmentation and boundary detection. The step-by-step portrayal underscores the transformation from a raw road image to a precise delineation of a pothole, encapsulating the essence of the algorithm's intended functionality. This example vividly demonstrates the algorithm's capacity to accurately detect potholes, providing invaluable insights for road maintenance and safety enhancements.



Fig. 8. Pothole example in clear daylight conditions

## 3.2.2 Example pothole 2

In the provided sequence of images in Figure 9, illustrates that the algorithm is tested on a wet asphalt road. a challenging environment due to the additional reflections that can obscure the edges of potholes. Initially, the original image presents the road with a visible water-filled pothole, where the wet surface creates a reflective condition. To mitigate this, a blurring technique is applied to the second image, likely using a Gaussian blur, which helps in smoothing out the noise and diminishes the effects of reflections, thus making the true edges of the pothole more discernible. Following this, Otsu's Thresholding is employed in the third image, a binarization technique that effectively separates the pothole from the pavement by transforming the image into a stark black and white contrast, highlighting the area of the pothole despite the wet conditions. The fourth image reveals the contours detected by the Canny Edge Detection algorithm, which distinctly marks the boundaries within the wet environment. Finally, the algorithm's ability to adapt and pinpoint the pothole's edges, perimeter is evidenced in the last image, where the detected boundaries are overlaid on the original image with green lines. This illustrates the algorithm's precision in identifying the pothole's edges,



affirming its robustness and utility in diverse and reflective environments like wet roads, which is critical for real-world applications in road maintenance and vehicle safety.



Fig. 9. Pothole example in wet road surface

## 3.2.3 Example pothole 3

As illustrated in Figure 10 the results underscore the Pothole Boundary Detection Algorithm's capability to accurately identify and outline potholes in difficult environment conditions, which contributing significantly to the advancement of automated road maintenance and safety measures. The algorithm's robust performance across different environmental conditions demonstrates its applicability in real-world scenarios, marking a step forward in addressing the critical need for efficient and reliable pothole detection systems.



Fig. 10. Example pothole 3 for challenging environment

## 4. Conclusions

This research successfully developed a Pothole Boundary Detection Algorithm using Python and the OpenCV library, achieving significant advancements in automated pothole detection. The algorithm demonstrated high accuracy in identifying and delineating potholes across diverse road conditions, directly addressing the primary research objective. By optimizing image processing techniques, the study not only improved the efficiency and accuracy of pothole detection but also contributed to safer road conditions and more effective road maintenance strategies. The findings offer a promising foundation for future developments in road surface anomaly detection, highlighting the potential for integrating more advanced computational methods. Overall, this study marks a pivotal step towards enhancing road safety and infrastructure management through innovative computer vision applications.

#### Acknowledgement

This research was funded by a grant from Ministry of Higher Education of Malaysia (Grant PJP/2022/FKE/S01853).

#### References

[1] Tsiotas, Dimitrios and Serafeim Polyzos. "The topology of urban road networks and its role to urban mobility." *Transportation research procedia* 24 (2017): 482-490. <u>https://doi.org/10.1016/j.trpro.2017.05.087</u>



- [2] Institute of Electrical and Electronics Engineers, NAECON 2018. "IEEE National Aerospace and Electronics Conference." (2018)
- [3] Lu, Hong Kun, Fei Song, Muhamad Mat Noor and Bingli Wu. "Exploring the Application of Knowledge-Enhanced Large Language Models in Automotive Marketing Education: A Case Study of ERNIE Bot." *Journal of Advanced Research in Technology and Innovation Management* 13, no. 1 (2024): 1-12. https://doi.org/10.37934/jartim.13.1.112
- [4] Dib, Jihad, Konstantinos Sirlantzis and Gareth Howells. "A review on negative road anomaly detection methods." *leee Access* 8 (2020): 57298-57316. <u>https://doi.org/10.1109/ACCESS.2020.2982220</u>
- [5] Ahmad, Tengku Noradeena Tengku and Siti Zaleha Abd Rasid. "Implementation of Building Maintenance Management System in an Organization." *Journal of Advanced Research in Technology and Innovation Management* 1, no. 1 (2021): 1-8.
- [6] Shah, Hairol Nizam Mohd, Marizan Sulaiman, Ahmad Zaki Shukor and Zalina Kamis. "Recognition and identification the position and location of tooth saw butt joint shape." *The International Journal of Advanced Manufacturing Technology* 98 (2018): 2497-2504. <u>https://doi.org/10.1007/s00170-018-2401-3</u>
- [7] Fan, Rui, Umar Ozgunalp, Brett Hosking, Ming Liu and Ioannis Pitas. "Pothole detection based on disparity transformation and road surface modeling." *IEEE Transactions on Image Processing* 29 (2019): 897-908. <u>https://doi.org/10.1109/TIP.2019.2933750</u>
- [8] S. Lopes and WSEAS (Organization). "Recent advances in computer science and networking : proceedings of the 2nd international conference on information technology and computer networks (ITCN '13)." Antalya, Turkey, October 8-10, 2013.
- [9] Krishnan, N. and M. Karthikeyan. "Institute of Electrical and Electronics Engineers. Madras Section. Podhigai Subsection, Institute of Electrical and Electronics Engineers. Madras Section." In Signal Processing/Computational Intelligence/Computer Joint Societies Chapter and Institute of Electrical and Electronics Engineers, 2016 IEEE International Conference on Computational Intelligence and Computing Research, pp. 15-17. 2016.
- [10] Akagic, Amila, Emir Buza and Samir Omanovic. "Pothole detection: An efficient vision based method using rgb colour space image segmentation." In 2017 40th International Convention on Information and Communication Technology, Electronics and Microelectronics (MIPRO), pp. 1104-1109. IEEE, 2017. https://doi.org/10.23919/MIPRO.2017.7973589
- [11] Li, Shuai, Chenxi Yuan, Donghai Liu and Hubo Cai. "Integrated processing of image and GPR data for automated pothole detection." *Journal of computing in civil engineering* 30, no. 6 (2016): 04016015. <u>https://doi.org/10.1061/(ASCE)CP.1943-5487.0000582</u>
- [12] Kim, Sujong, Dongmahn Seo and Soobin Jeon. "Improvement of Tiny Object Segmentation Accuracy in Aerial Images for Asphalt Pavement Pothole Detection." Sensors 23, no. 13 (2023): 5851. <u>https://doi.org/10.3390/s23135851</u>
- [13] Lokeshwor, Huidrom, Lalit K. Das and Savita Goel. "Robust method for automated segmentation of frames with/without distress from road surface video clips." *Journal of Transportation Engineering* 140, no. 1 (2014): 31-41. <u>https://doi.org/10.1061/(ASCE)TE.1943-5436.0000564</u>
- [14] Koch, Christian and Ioannis Brilakis. "Pothole detection in asphalt pavement images." *Advanced engineering informatics* 25, no. 3 (2011): 507-515. <u>https://doi.org/10.1016/j.aei.2011.01.002</u>
- [15] Shah, HN Mohd, M. Sulaiman, A. Z. Shukor and M. Z. Ab Rashid. "Vision based identification and detection of initial, mid and end points of weld seams path in Butt-Welding joint using point detector methods." *Journal of Telecommunication, Electronic and Computer Engineering (JTEC)* 8, no. 7 (2016): 57-61.
- [16] Elharrouss, Omar, Youssef Hmamouche, Assia Kamal Idrissi, Btissam El Khamlichi and Amal El Fallah-Seghrouchni.
  "Refined edge detection with cascaded and high-resolution convolutional network." *Pattern Recognition* 138 (2023): 109361. <u>https://doi.org/10.1016/j.patcog.2023.109361</u>
- [17] Tiwari, Mayank, Subir Singh Lamba and Bhupendra Gupta. "An image processing and computer vision framework for efficient robotic sketching." *Procedia Computer Science* 133 (2018): 284-289. <u>https://doi.org/10.1016/j.procs.2018.07.035</u>
- [18] Goel, Anamika, Bibhas Chandra Gupta, Adesh Singh, Aman Mishra and Akshay Kumar. "Enhancement of Potholes Detection using SSD Algorithm." *International Journal for Research in Applied Science a Engineering Technology* (2020).
- [19] Wang, B., L. L. Chen and Z. Y. Zhang. "A novel method on the edge detection of infrared image." *Optik* 180 (2019): 610-614. <u>https://doi.org/10.1016/j.ijleo.2018.11.113</u>
- [20] Baek, Ji-Won and Kyungyong Chung. "Pothole classification model using edge detection in road image." Applied Sciences 10, no. 19 (2020): 6662. <u>https://doi.org/10.3390/app10196662</u>
- [21] Liu, Dujin, Shiji Zhou, Rong Shen and Xuegang Luo. "Colour image edge detection method based on the improved whale optimization algorithm." *IEEE Access* 11 (2023): 5981-5989. <u>https://doi.org/10.1109/ACCESS.2023.3236761</u>



- [22] Gurwani, Priya, Rubi Mandal, Shruti Chaudhari, Mitali Jadhav and Sejal Sonawane. "Smart IOT Based Pothole Detection and Filling System." In 2023 International Conference on Intelligent Systems for Communication, IoT and Security (ICISCoIS), pp. 472-477. IEEE, 2023. <u>https://doi.org/10.1109/ICISCoIS56541.2023.10100458</u>
- [23] Ping, Ping, Xiaohui Yang and Zeyu Gao. "A deep learning approach for street pothole detection." In 2020 IEEE Sixth International Conference on Big Data Computing Service and Applications (BigDataService), pp. 198-204. IEEE, 2020. <u>https://doi.org/10.1109/BigDataService49289.2020.00039</u>
- [24] Wu, Junyi, Wujie Zhou, Xiaohong Qian, Jingsheng Lei, Lu Yu and Ting Luo. "MENet: Lightweight multimodality enhancement network for detecting salient objects in RGB-thermal images." *Neurocomputing* 527 (2023): 119-129. <u>https://doi.org/10.1016/j.neucom.2023.01.024</u>
- [25] Murshed, M. "Institute of Electrical and Electronics Engineers and International Association for Pattern Recognition, 2018 International Conference on Digital Image Computing: Techniques and Applications (DICTA)." Canberra, Australia, 10 December-13 December 2018.
- [26] Kaur, Beant and Anil Garg. "Mathematical morphological edge detection for remote sensing images." In 2011 3rd international conference on electronics computer technology, vol. 5, pp. 324-327. IEEE, 2011. https://doi.org/10.1109/ICECTECH.2011.5942012
- [27] Du, Eliza Yingzi, C. Chang and Paul D. Thouin. "Thresholding video images for text detection." In 2002 International Conference on Pattern Recognition, vol. 3, pp. 919-922. IEEE, 2002. <u>https://doi.org/10.1109/ICPR.2002.1048184</u>
- [28] Raof, R. A. A., Zaleha Salleh, S. I. Sahidan, M. Y. Mashor, SS Md Noor, F. Mohamad Idris and H. Hasan. "Colour thresholding method for image segmentation algorithm of Ziehl-Neelsen sputum slide images." In 2008 5th International Conference on Electrical Engineering, Computing Science and Automatic Control, pp. 212-217. IEEE, 2008. https://doi.org/10.1109/ICEEE.2008.4723398
- [29] Institute of Electrical and Electronics Engineers. "Bangalore Section and Institute of Electrical and Electronics Engineers, Proceedings of IEEE CONECCT 2020." 6th International Conference on Electronics, Computing and Communication Technologies, July 2-4, 2020.
- [30] Du, Yingzi, Chein-I. Chang and Paul David Thouin. "Unsupervised approach to colour video thresholding." *Optical Engineering* 43, no. 2 (2004): 282-289. <u>https://doi.org/10.1117/1.1637364</u>
- [31] Du, Eliza Yingzi, C. Chang and Paul D. Thouin. "Thresholding video images for text detection." In 2002 International Conference on Pattern Recognition, vol. 3, pp. 919-922. IEEE, 2002. <u>https://doi.org/10.1109/ICPR.2002.1048184</u>
- [32] Shah, Hairol Nizam Mohd, M. Z. A. Rashid, Zalina Kamis, Muhammad Nizam Kamarudin, Mohd Fairus Abdollah and Alias Khamis. "Implementation of Object Recognition Based on Type of Vehicle Entering Main Gate." Indonesian Electrical Engineering and Journal of Computer Science 3, no. 2 (2016): 458-467. https://doi.org/10.11591/ijeecs.v3.i2.pp458-467
- [33] Institute of Electrical and Electronics Engineers. "Bangalore Section and Institute of Electrical and Electronics Engineers, Proceedings of IEEE CONECCT 2020." 6th International Conference on Electronics, Computing and Communication Technologies, July 2-4, 2020.
- [34] Kaushik, Vineet and Birinderjit Singh Kalyan. "Pothole detection system: A review of different methods used for detection." In 2022 Second International Conference on Computer Science, Engineering and Applications (ICCSEA), pp. 1-4. IEEE, 2022. <u>https://doi.org/10.1109/ICCSEA54677.2022.9936360</u>
- [35] Wang, Penghui, Yongbiao Hu, Yong Dai and Mingrui Tian. "Asphalt pavement pothole detection and segmentation based on wavelet energy field." *Mathematical Problems in Engineering* 2017, no. 1 (2017): 1604130. <u>https://doi.org/10.1155/2017/1604130</u>
- [36] Koch, Christian and Ioannis Brilakis. "Pothole detection in asphalt pavement images." *Advanced engineering informatics* 25, no. 3 (2011): 507-515. <u>https://doi.org/10.1016/j.aei.2011.01.002</u>
- [37] Pehere, Saurabh, Prajwal Sanganwar, Shashikant Pawar and Ashwini Shinde. "Detection of pothole by image processing using UAV." *Journal of Science and Technology* 5, no. 3 (2020): 2456-5660. <u>https://doi.org/10.46243/jst.2020.v5.i3.pp101-110</u>
- [38] Samat, Nazrul Azlan Abdul, Norfifah Bachok, Norihan Md Arifin and Ion Pop. "The Importance of Adopting Response Surface Methodology to Optimize the Flow and Heat Transfer of Carbon Nanotube Nanofluid over a Stretching or Shrinking Sheet."
- [39] Shah, Hairol Nizam Mohd, Marizan Sulaiman, Ahmad Zaki Shukor and Zalina Kamis. "An experiment of detection and localization in tooth saw shape for butt joint using KUKA welding robot." *The International Journal of Advanced Manufacturing Technology* 97 (2018): 3153-3162. <u>https://doi.org/10.1007/s00170-018-2092-9</u>
- [40] Azizan, Farah Liyana, Sathasivam, Saratha, Velavan, Muralym, Azri, Nur Rusyidah and Abdul Manaf, Nur Iffah Rafhanah. "Prediction of Drug Concentration in Human Bloodstream using Adams-Bashforth-Moulton Method," Journal of Advanced Research in Applied Sciences and Engineering Technology, vol. 29, (2023): 2. <u>https://doi.org/10.37934/araset.29.2.5371</u>



- [41] Hong, Lin, Yifei Wan and Anil Jain. "Fingerprint image enhancement: algorithm and performance evaluation." *IEEE transactions on pattern analysis and machine intelligence* 20, no. 8 (1998): 777-789. <u>https://doi.org/10.1109/34.709565</u>
- [42] T. Kim and S.-K. Ryu, "Journal of Emerging Trends in Computing and Information Sciences Review and Analysis of Pothole Detection Methods," vol. 5, no. 8, 2014. <u>http://www.cisjournal.org</u>
- [43] Sathya, R. and B. Saleena. "A framework for designing unsupervised pothole detection by integrating feature extraction using deep recurrent neural network." Wireless Personal Communications 126, no. 2 (2022): 1241-1271. <u>https://doi.org/10.1007/s11277-022-09790-z</u>
- [44] Janani, P., J. Premaladha and K. S. Ravichandran. "Image enhancement techniques: A study." *Indian Journal of Science and Technology* 8, no. 22 (2015): 1-12. <u>https://doi.org/10.17485/ijst/2015/v8i22/79318</u>
- [45] Akagic, Amila, Emir Buza and Samir Omanovic. "Pothole detection: An efficient vision based method using rgb colour space image segmentation." In 2017 40th International Convention on Information and Communication Technology, Electronics and Microelectronics (MIPRO), pp. 1104-1109. IEEE, 2017. https://doi.org/10.23919/MIPRO.2017.7973589
- [46] Koch, Christian and Ioannis Brilakis. "Pothole detection in asphalt pavement images." *Advanced engineering informatics* 25, no. 3 (2011): 507-515. <u>https://doi.org/10.1016/j.aei.2011.01.002</u>
- [47] Du, Zhenyu, Jie Yuan, Feipeng Xiao and Chamod Hettiarachchi. "Application of image technology on pavement distress detection: A review." *Measurement* 184 (2021): 109900. <u>https://doi.org/10.1016/j.measurement.2021.109900</u>
- [48] S. Lopes and WSEAS (Organization). "Recent advances in computer science and networking : proceedings of the 2nd international conference on information technology and computer networks (ITCN '13)." Antalya, Turkey, October 8-10, 2013.
- [49] Issac, Ashish, M. Partha Sarathi and Malay Kishore Dutta. "An adaptive threshold based image processing technique for improved glaucoma detection and classification." *Computer methods and programs in biomedicine* 122, no. 2 (2015): 229-244. <u>https://doi.org/10.1016/j.cmpb.2015.08.002</u>
- [50] Goh, Ta Yang, Shafriza Nisha Basah, Haniza Yazid, Muhammad Juhairi Aziz Safar and Fathinul Syahir Ahmad Saad. "Performance analysis of image thresholding: Otsu technique." *Measurement* 114 (2018): 298-307. <u>https://doi.org/10.1016/j.measurement.2017.09.052</u>
- [51] Krishnan, N. and M. Karthikeyan. "Institute of Electrical and Electronics Engineers. Madras Section. Podhigai Subsection, Institute of Electrical and Electronics Engineers. Madras Section." In Signal Processing/Computational Intelligence/Computer Joint Societies Chapter and Institute of Electrical and Electronics Engineers, 2016 IEEE International Conference on Computational Intelligence and Computing Research, pp. 15-17. 2016.
- [52] Katageri, Madhura, Manisha Mandal, Mansi Gandhi, Navin Koregaonkar and Prof Sengupta. "Automated management of pothole related disasters using image processing and geotagging." *arXiv preprint arXiv:1610.08808* (2016).
- [53] Ajay, Aketi, S. Revathy, Bheemireddy Nagavijayasivasuryaprakashreddy, Mary Posonia and B. Ankayarkanni. "Application of Image Processing Techniques for Pothole Detection." In 2022 6th International Conference on Intelligent Computing and Control Systems (ICICCS), pp. 1612-1617. IEEE, 2022. https://doi.org/10.1109/ICICCS53718.2022.9788349